
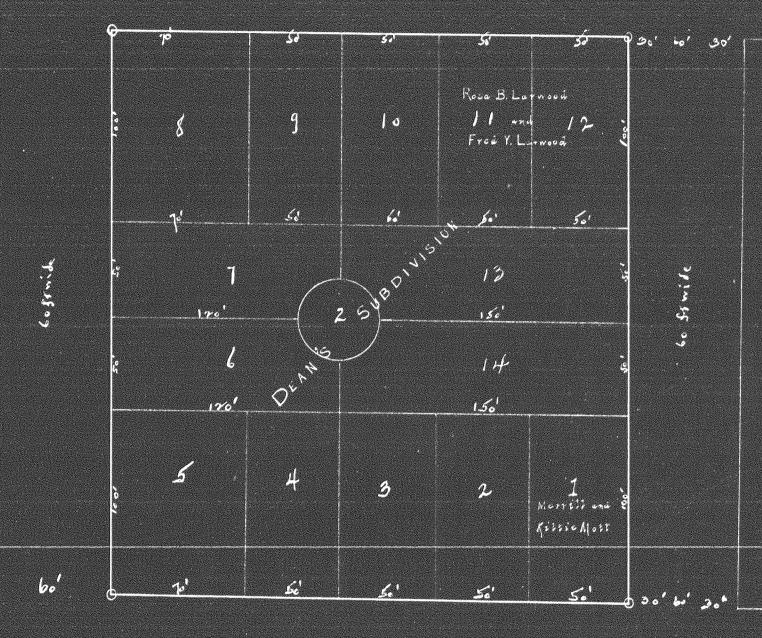
PLAT OF DUAL'S SUPERIOR OF MOCK (2) THE EAST BLOCK LOW PLEASANT VIEW ADDITION TO HOOD I TYER OR 3-0 . A. . 1903.







bo stride

wife ,S, A. Dean and D. C. Den, wife and husband, and personally known to me to be the identical. individuals who signed this lat, and they severally acknowledged to me that they executed the same for the uses and purposes therein set forth. Witness sy hand and notarial seal this 29th day of Sept, 1903.

Wotary soal


State of Oregon)

County of Waseo) 38

This is to certify that on this 25" day of Sept. A.D. 1907, personally appeared before me, the undersigned Notary Public, T.F. Shepler, and Alfred J. Shepler, both single man, who signed this plat, and they severally acknowledged to me that they executed the same for the uses and purposes therein set forth.

ACTIONEDGEMAN

Witness my hand and Notarial seal this 20th day of Sept, 1903.



Swin Soft inch

So gi wide

lio.

30

 $(\gamma, 1)$

60 ft wide

John Leland Henderson, Notary Public for the State of Oregon.

> John Leland Henderson, Notary Public for the State of Oragon, residing at Hood River, Oragon.

6.0

270 feet by 300 feet of Block 2 of Pleasant View. 2. Block and Lot lines run W 0°32'8" Sand E,0°32' 8"Nan -d N.0º5'8"W and S.0º5'8"E. 3. The Lot corner was marked by wood stakes at points. , indicated by X the Block corners are marked by Iron Gas

pipe 3./8 in Dia set 2 feet long, 2 feet in ground. 4. The part platted is surrounded by --- lines. SURVEYON'S CENTIFICADE.

L.B. AND 1. The land platted constats of the whole of the east

State of Oreport) Country of Wesses) 28

Whis is to certify, that I have carefully surveyed the land covered by this Plat, the east 270 feet of Block 2 PLeasant View. I surveyed and subdivided said land into 14. lots, having reference to the original survey of the Plat. or Pleasant View, setting 3/8 in Iron Gas pipe at the point -s marked on said Plat 0 and setting wooden stakes at points marked on said Plat X; that the courses and distances. marked on said plat are and the whole survey of said land. is correct to the best or my knowledge and beleif, and that said Survey was made to the best of my ability on the 13th. day of Lug, A. 7.1905. Witness my hand and seal this 29th day of Sept. 1903.

John Leland Henderson.

Surveyor and Notary Public. for the State of Oregon. Approved by the City Council of Hood River, this 7th.

day of October, A.D. 1903. Attest J.R.Nickelsen, City Recorder.

T. R.Coon, Mayor.

Filed for Record October, 13th, 1903. A.E.Lake, Clerk. By S. solton, Deputy.

DEDICATION Filed for record October, 13th, 1903 at 8 A.M. State of Oregon, County of Wasco, SS.

This is to certify that we are the owner in fee simple. of the East 270 feet of Block 2, Pleasantview, now an addition to the city of Hood River, County of Wasco and State of Oregon, as par the official plat of said addition on file and of record in the office of the County Clerk of said County of Wasco.

That we, T.F.Shepler and Alfred J.Shepler, acquired tit le to said land, (inter alia) by Warranty Deed from E.L. Smith and Georgianne Smith, his wife, May, 25, 1901, recorded in deed records of said County in Book 31, at page, 587, that we Ross B. Larwood, a widow, and Fred Y. Larwood a single man, acquired title to 100 feet square now being all of Lots 11 and 12 of said plat, by warranty deed from said T.F. Shepler and Alfred J. Shepler, dated April, 9,1903 recorded in Book 36 at page 626 of said county and State that we Merrill Mott and Kittle Mott, acquired title to 50 by 100 feat now being Lot 1, of said Plat by Warranty Ded, dated June, 13", 1903, recorded in Book 36 at page 286 of said County and State that I. S.A.Dean acquired

title to 120 feet now being Lots 4,5,6,7,8, and 9 of said Plat by Warranty Deed, dated April 14, 1907, recorded in Book 35, page 565 in said County and State that we hereby declare that the above land is conveyed by this plat to be hereafter known as Dean's Subdivision of Block 2 East of Block 1, of Pleasantview Addition to Hood River, Oragon and that we do hereby dedicate said plat to the use of the public forever.

Witness our hands and seals this 26th day of September, Λ.Ο.1903. Witnesse:: John Lelard donderson Louis A. Henderson Merrill Mott


T.F.Sheplar Alfred J. Shepler Rosad. Larwood Fred Y, Larwood Kittie Mott S.A.Dean 0.C.Dean ACKNONLED IEMENT.

scol) seal) . इ.स.) इ.स. १ 8.6% **ECD** (Seal) i seal)

 $\mathcal{L}_{q,q}^{(n)}(x_{q}) = \mathcal{L}_{q}$

State of Oregon) County of Waseo)SS

This is to certify that on this 29th day of Sept.A.... 1///203, personally appeared before me, the undersigned a Notard Fublic, Rosa F. Larwood, e. widow, and Fred Y. Larwood // mother and son, Merrill Mott and Kittle Mott, husband and



Tradition

Lugand.

1.The Lond Flatted consists of the whole of the East 270 feet by 300 feet of Flock 2 of Floasantview. 2.Block and lot lines sunW Of 32⁸8"S and Z of 32⁸8" f and N Of 5¹3" W and S Of 5¹8" Z.

3 The Lot corner was marked by wood stakes at points indicated by X the Block corners are marked by Iron Cas Spine 1/8 in Dia set 2 feet long,2 feet in ground. 4.The part platted is surrounded by lines

Survyor's Certificete.

State of Gregont

County of Wheel

°00

601

•

This is to certify that I have carefully surwoyed the land covered by this Plat, the East 270 feet of Block 2 Pleasantwise, I surveyed and subdivided said land into 14 lots, having references to the origins? survey of t the Plat of Pleasantwise, satting 3/8 in Iron gas, pips at the points marked on said Plat 6 and satting wooden stakes at points marked on said Plat 3, that the courses and distances marked on said plat are, and the dolarsurwey of said land is correct to the host of ay knowledge and ballef, and that said Survey say much to the best of

my ability on the 13th day of Aug A.D.1003.

Witness my hand and seal this 29th day of sept 1903.

John Leland Henedarson

Surveyor and Notary Public for the State of Oregon.

Approved by the City Council of Hood River, this 7th days of October A.D.1903. E.R.Coon Mayor. Attest

R Nickelson City Becorder .

Filed for record October 13th 1903.

A.E.Lako Clark BY S.Solton depity